

300M

2.40M

1ST MAIN ROAD

Void

2.88 | 39.84 | 61.65 |

2.88 39.84

0.00 8.16 61.65

2.88 39.84 61.65

Proposed FAR Area

(Sq.mt.)

Resi.

220.35

0.00

Total FAR

Area

(Sq.mt.)

220.35

220.35

Tnmt (No.)

04

SECTION A-A

KEY PLAN

Deductions (Area in Sq.mt.)

......

GL

FAR &Tenement Details

No. of

Block :A (A)

Stilt Floor

72.69

Same Bldg

Total Built

StairCase

0.00 2.88

16.33 | 11.52 |

11.52

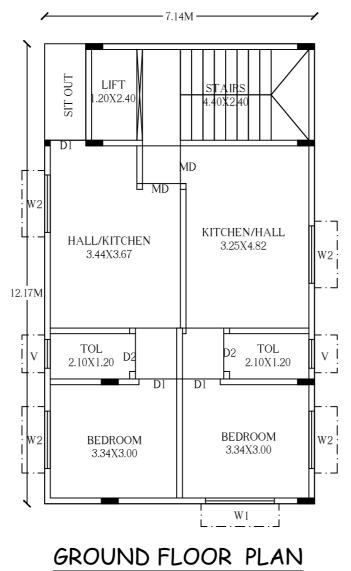
Up Area

(Sq.mt.)

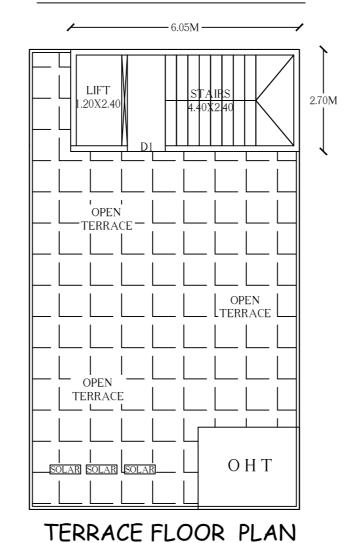
352.57

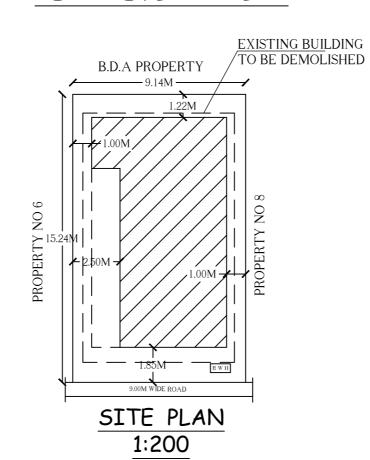
352.57

11.40M



LIFT 1.20X2.40 3.25X1.50 KITCHEN HALL 3.25X2.37 3.44X6.17 TOL 2.19X2.00 BEDROOM BEDROOM 3.34X3.00 TYPICAL FIRST & SECOND FLOOR PLAN





Block Structure

Bldg upto 11.5 mt. Ht.

Prop. Reqd./Unit Reqd.

Block Land Use

Prop.

Category

Approval Condition:

This Plan Sanction is issued subject to the following conditions:

1. Sanction is accorded for the Residential Building at 030(OLD NO 7), 1ST MAIN ROAD. CHENGAIAH COMPOUND KRISHNA NAGAR, BANGALORE. Bangalore. a). Consist of 1Stilt + 1Ground + 2 upper floors+ terrace floor only.

2. Sanction is accorded for Residential use only. The use of the building shall not be deviated to any other use.

3.61.65 area reserved for car parking shall not be converted for any other purpose. 4. Development charges towards increasing the capacity of water supply, sanitary and power main has to be paid to BWSSB and BESCOM if any.

5. Necessary ducts for running telephone cables, cubicles at ground level for postal services & space for dumping garbage within the premises shall be provided.

6. The applicant shall INSURE all workmen involved in the construction work against any accident / untoward incidents arising during the time of construction.

7. The applicant shall not stock any building materials / debris on footpath or on roads or on drains. The debris shall be removed and transported to near by dumping yard.

8. The applicant shall maintain during construction such barricading as considered necessary to prevent dust, debris & other materials endangering the safety of people / structures etc. in

9. The applicant shall plant at least two trees in the premises.

a frame and displayed and they shall be made available during inspections.

having a minimum total capacity mentioned in the Bye-law 32(a).

10.Permission shall be obtained from forest department for cutting trees before the commencement

11.License and approved plans shall be posted in a conspicuous place of the licensed premises. The building license and the copies of sanctioned plans with specifications shall be mounted on

12.If any owner / builder contravenes the provisions of Building Bye-laws and rules in force, the Architect / Engineer / Supervisor will be informed by the Authority in the first instance, warned in the second instance and cancel the registration if the same is repeated for the third time. 13. Technical personnel, applicant or owner as the case may be shall strictly adhere to the duties and responsibilities specified in Schedule - IV (Bye-law No. 3.6) under sub section IV-8 (e) to (k). 14. The building shall be constructed under the supervision of a registered structural engineer. 15.On completion of foundation or footings before erection of walls on the foundation and in the case of columnar structure before erecting the columns "COMMENCEMENT CERTIFICATE" shall be obtained. 16.Drinking water supplied by BWSSB should not be used for the construction activity of the building. 17. The applicant shall ensure that the Rain Water Harvesting Structures are provided & maintained in good repair for storage of water for non potable purposes or recharge of ground water at all times

18.If any owner / builder contravenes the provisions of Building Bye-laws and rules in force, the authority will inform the same to the concerned registered Architect / Engineers / Supervisor in the first instance, warn in the second instance and cancel the registration of the professional if the same is repeated for the third time.

19. The Builder / Contractor / Professional responsible for supervision of work shall not shall not materially and structurally deviate the construction from the sanctioned plan, without previous approval of the authority. They shall explain to the owner s about the risk involved in contravention of the provisions of the Act, Rules, Bye-laws, Zoning Regulations, Standing Orders and Policy Orders of

20. In case of any false information, misrepresentation of facts, or pending court cases, the plan sanction is deemed cancelled.

Special Condition as per Labour Department of Government of Karnataka vide ADDENDUM (HosadaagiHoodike) Letter No. LD/95/LET/2013, dated: 01-04-2013 :

Registration of

Applicant / Builder / Owner / Contractor and the construction workers working in the construction site with the "Karnataka Building and Other Construction workers Welfare Board"should be strictly adhered to

2. The Applicant / Builder / Owner / Contractor should submit the Registration of establishment and list of construction workers engaged at the time of issue of Commencement Certificate. A copy of the same shall also be submitted to the concerned local Engineer in order to inspect the establishment and ensure the registration of establishment and workers working at construction site or work place. 3. The Applicant / Builder / Owner / Contractor shall also inform the changes if any of the list of workers engaged by him.

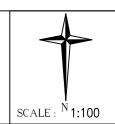
4.At any point of time No Applicant / Builder / Owner / Contractor shall engage a construction worker in his site or work place who is not registered with the "Karnataka Building and Other Construction workers Welfare Board".

1.Accommodation shall be provided for setting up of schools for imparting education to the children o f construction workers in the labour camps / construction sites.

2.List of children of workers shall be furnished by the builder / contractor to the Labour Department which is mandatory.

3. Employment of child labour in the construction activities strictly prohibited. 4. Obtaining NOC from the Labour Department before commencing the construction work is a must. 5.BBMP will not be responsible for any dispute that may arise in respect of property in question. 6.In case if the documents submitted in respect of property in question is found to be false or fabricated, the plan sanctioned stands cancelled automatically and legal action will be initiated.

7. THE OWNER / BUILDER SHOULD ENSURE THE REQUIRED SAFETY MEASURES WHILE EXCAVATION FOR BASEMENT/FOUNDATION AND CONSTRUCTING THE BASEMENT/ FOUNDATION/STILT AND UPPER FLOORS WITH REGARD TO THE STABILITY OF THE STRUCTURE, SAFETY OF THE NEIGHBOURS AND CONSTRUCTION LABOURERS. OWNER/BUILDER WILL BE HELD RESPONSIBLE FOR ANY LAPSES IN THIS REGARD.



AREA STATEMENT (BBMP)	VERSION NO.: 1.0.15	L			
ARLA STATEMENT (BBMF)					
PROJECT DETAIL:	VERSION DATE: 08/09/2020				
	T 51.11. 5 11.41.				
Authority: BBMP	Plot Use: Residential				
Inward_No: BBMP/Ad.Com./SUT/0684/20-21	Plot SubUse: Residential				
Application Type: Suvarna Parvangi	Land Use Zone: Residential (Main)				
Proposal Type: Building Permission	Plot/Sub Plot No.: 030(OLD NO 7),				
Nature of Sanction: NEW	Khata No. (As per Khata Extract): 62-7				
Location: RING-II	Locality / Street of the property: 1ST M COMPOUND KRISHNA NAGAR, BAN				
Building Line Specified as per Z.R: NA					
Zone: South					
Ward: Ward-153					
Planning District: 210-Jayanagar					
AREA DETAILS:	•	SQ.MT.			
AREA OF PLOT (Minimum)	(A)	139.29			
NET AREA OF PLOT	(A-Deductions)	139.29			
COVERAGE CHECK	•	-			
Permissible Coverage area	(75.00 %)	104.47			
Proposed Coverage Area (52.19 %)	72.69			
Achieved Net coverage are	ea (52.19 %)	72.69			
Balance coverage area left	(22.81 %)	31.78			
FAR CHECK		<u> </u>			
Permissible F.A.R. as per z	coning regulation 2015 (1.75)	243.76			
	g I and II (for amalgamated plot -)	0.00			
Allowable TDR Area (60%	of Perm.FAR)	0.00			
Premium FAR for Plot with	n Impact Zone (-)	0.00			
Total Perm. FAR area (1.7		243.76			
Residential FAR	,	220.35			
Proposed FAR Area	220.35				
Achieved Net FAR Area (1	220.35				
Balance FAR Area (0.17)	23.41				
BUILT UP AREA CHECK					
Proposed BuiltUp Area 35					
Achieved BuiltUp Area		352.57			
1		1 002.01			

Approval Date: 11/19/2020 1:56:57 PM

Color Notos

Color Notes	
COLOR INDEX	
PLOT BOUNDARY	
ABUTTING ROAD	
PROPOSED WORK (COVERAGE AREA)	
EXISTING (To be retained)	


SCHEDULE OF JOINERY:							
	BLOCK NAME	NAME	LENGTH	HEIGHT	NOS		
	A (A)	D2	0.90	2.10	02		
	A (A)	D1	1.00	2.10	14		

SCHEDULE OF JOINERY:

EXISTING (To be demolished)

BLOCK NAME	NAME	LENGTH	HEIGHT	NOS	
A (A)	W2	1.20	1.20	04	
A (A)	W1	2.00	1.20	28	

OWNER / GPA HOLDER'S SIGNATURE OWNER'S ADDRESS WITH ID NUMBER & CONTACT NUMBER: 1)NOORUL HAQ & 2)ARIFA FATHIMA NO 27/15, ALBERT VICTOR ROAD, KALASIPALYAM, BANGALORE.



ARCHITECT/ENGINEER/SUPERVISOR 'S SIGNATURE

Lakshimikantha. S BCC/BL-3.6/E-3256/08-09



PROJECT TITLE

PLAN SHOWING THE PROPOSED RESIDENTIAL BUILDING ON PROPERTY NO: 030(OLD NO 7), 1ST MAIN ROAD, CHENGAIAH COMPOUND KRISHNA NAGAR, BANGALORE. WARD NO: 153(OLD NO 62), PID NO: 62-75-030. AFTER DISMANTLING THE EXISTING BUILDING.

DRAWING TITLE

SHEET NO: 1

The plans are approved in accordance with the acceptance for approval by the Assistant Director of town planning (SOUTH) on date:19/11/2020 vide lp number: BBMP/Ad.Com./SUT/0684/20-21

Residential

Block USE/SUBUSE Details

Required Parking(Table 7a)

Block Use

Residential

SubUse

Plotted Resi

development

Block Name

Name

A (A)

ELEVATION

•	•				
Vehicle Type	Reqd.		Achieved		
	No.	Area (Sq.mt.)	No.	Area (Sq.mt.)	
Car	3	41.25	3	41.25	
Total Car	3	41.25	3	41.25	
Other Parking	-	-	-	20.40	
Total		41 25		61.65	

Block SubUse

Plotted Resi

development

(Sq.mt.)

50 - 225

to terms and conditions laid down along with this building plan approval.

This approval of Building plan/ Modified plan is valid for two years from the date of issue of plan and building licence by the competent authority.

ASSISTANT DIRECTOR OF TOWN PLANNING (SOUTH

BHRUHAT BENGALURU MAHANAGARA PALIKE

,	,								
Floor Name	Total Built Up Area (Sq.mt.)	Jp Area				Proposed FAR Area (Sq.mt.)	Total FAR Area (Sq.mt.)	Tnmt (
(Sq.mi.)	(Sq.iii.)	StairCase	Lift	Lift Machine	Void	Parking	Resi.	(Sq.iii.)	
Terrace Floor	19.21	16.33	0.00	2.88	0.00	0.00	0.00	0.00	
Second Floor	86.89	0.00	2.88	0.00	10.56	0.00	73.45	73.45	
First Floor	86.89	0.00	2.88	0.00	10.56	0.00	73.45	73.45	
Ground Floor	86.89	0.00	2.88	0.00	10.56	0.00	73.45	73.45	

Parking Check (Table 7b)

Regd.